isardSAT[®]

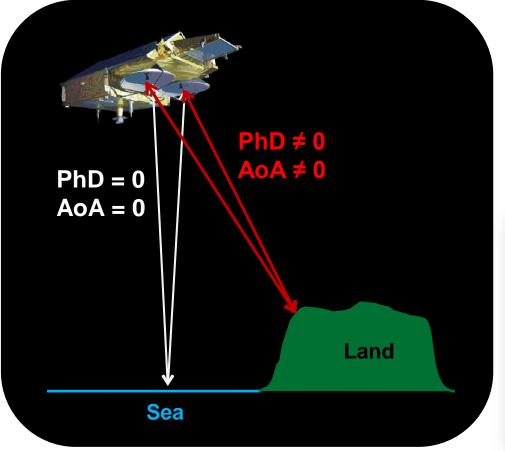
CryoSat-2 SARin (and beyond) for Coastal Altimetry

CP4O Phase II Final Meeting, 10 December 2015, ESRIN, Rome

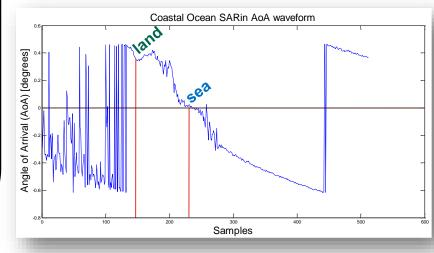
isardSAT Table of Contents

- Phase I investigation
- Phase I results
- Aim of Phase II work
- Proposed improvement solution (I)
- Proposed improvement solution (II)
- Proposed improvement solution (III): New solution for every modes
- Assessment
- Conclusions
- Looking forward

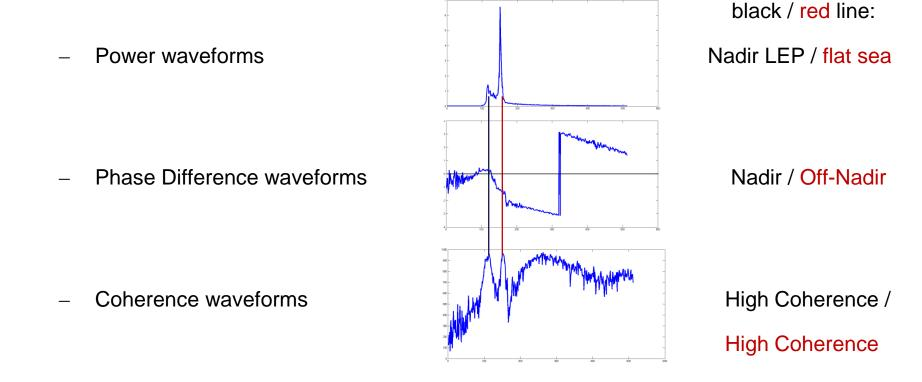
SARinM: The Across-Track discrimination is based in the Phase Difference (PhD) \rightarrow Angle of Arrival (AoA)



SARin Mode allows discrimination of coastal echoes between sea and land



• L1 data used in the processing:

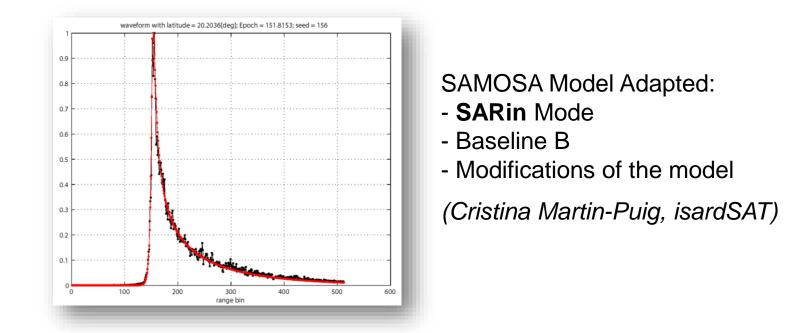


– Plus: geolocation, Roll, Altitude, Window_delay...

• Algorithm developed:

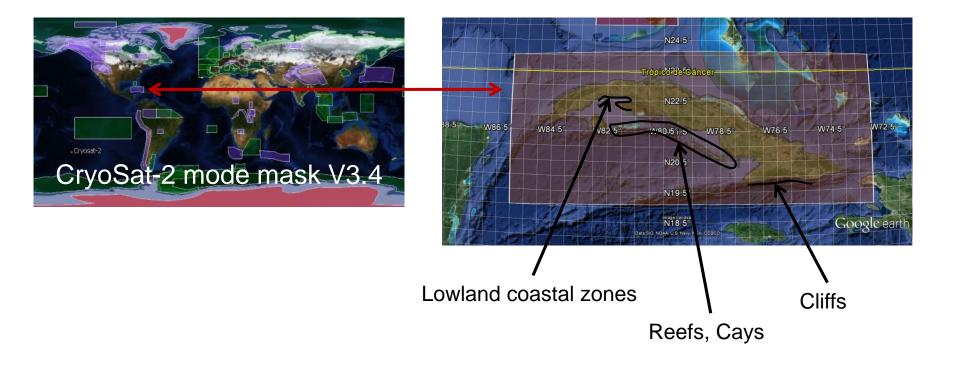
1. Iterative process to find a seed for the L2 retracker avoiding off-nadir targets.

2. The L2 processing consists in a retracking method, inherited from the SAMOSA model.

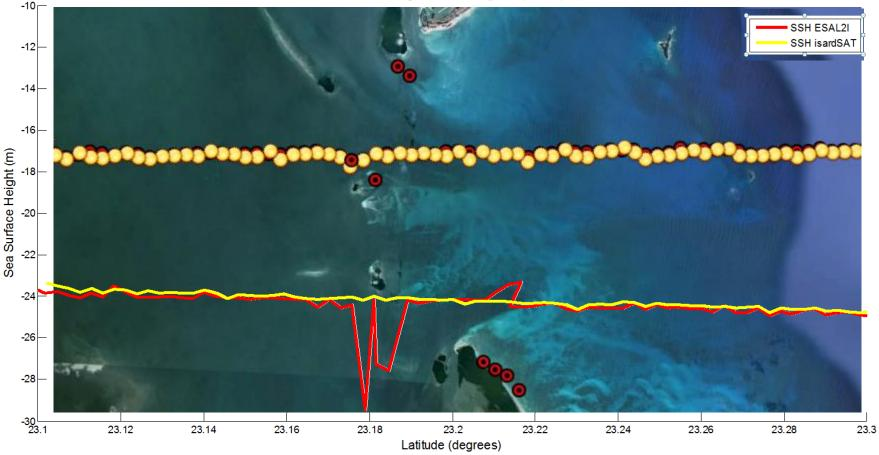


Zones of interest for this investigation:

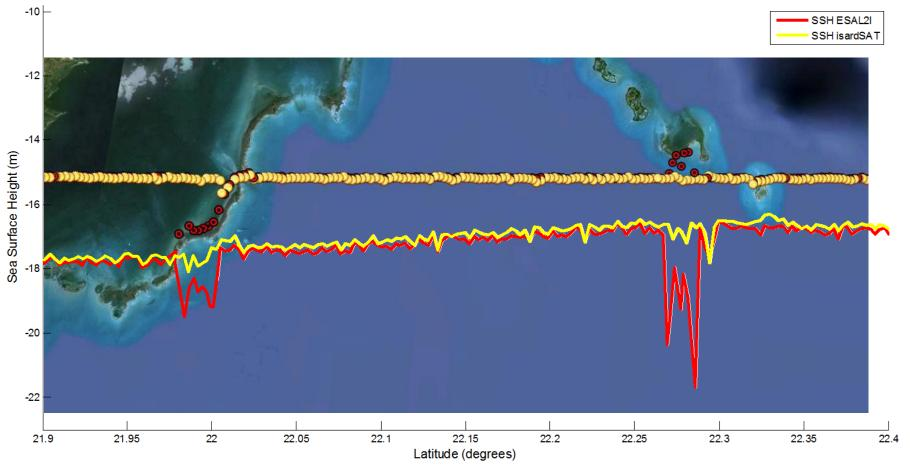
• CP4O request for specific SARin mode area: The Cuban Archipelago



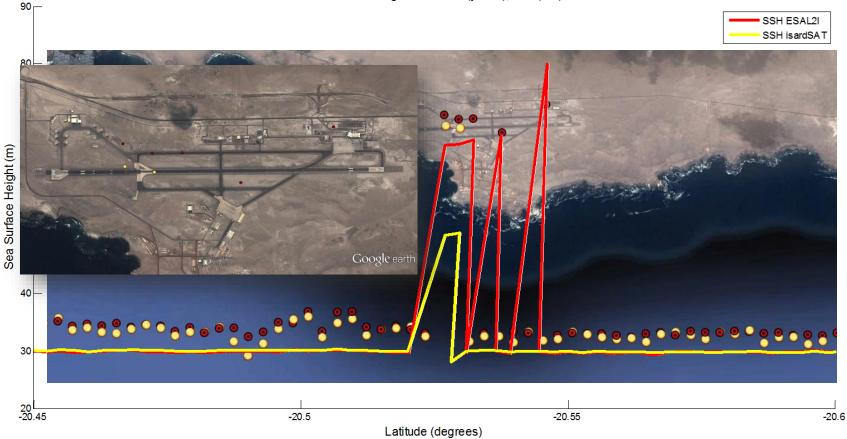
Example 1: CUBA, pass over North cays



Example 2: CUBA, pass over SW cays



Example 3: CHILE, parallel track wrt to coast line



Example 3: CHILE, parallel track wrt to coast line

90 SSH ESAL2I SSH isardSAT 80 ude = -20.5199(deg); Epoch = 153.110 -20.5226[deg]; Epoch = 149.3144; seed = 23 tude = -20.5254[deg]; Epoch = 149.9876; seed = 2 70 Sea Surface Height (m) ଓ ଅ 40 88000 18 000000000000 30 20 -20.45 -20.55 -20.5 -20.6 Latitude (degrees)

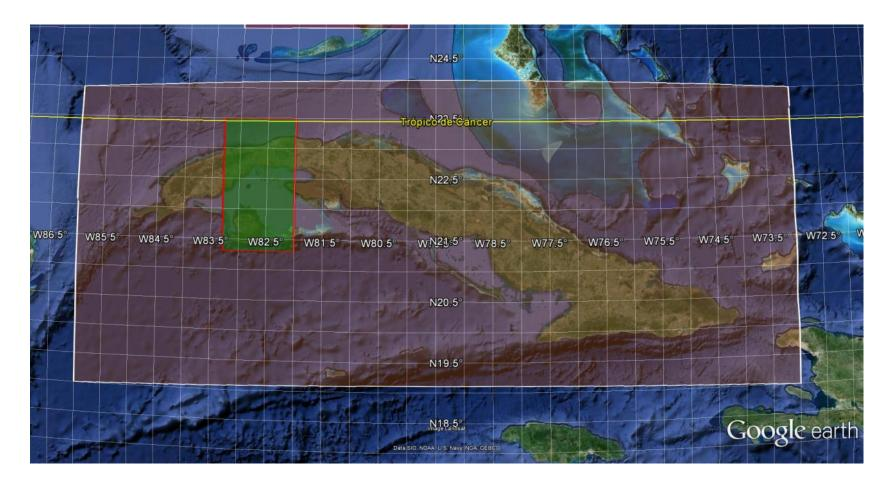
The aim of this Phase II work is about to improve the Phase I results by:

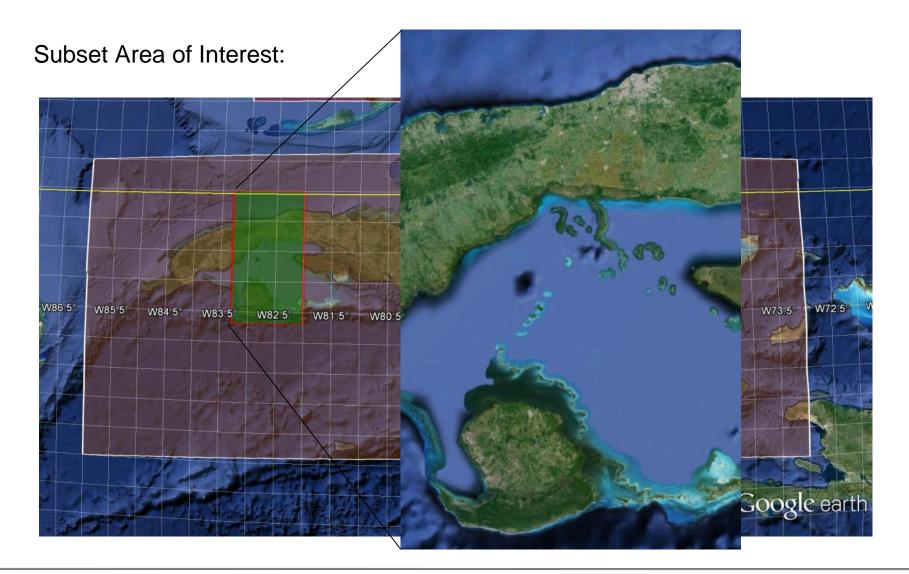
- Modifying the retracker seed production algorithms
- Working on the waveform shape
- Fine tuning of the retracking solution

Extensive assessment of the method's results in a subset data sample

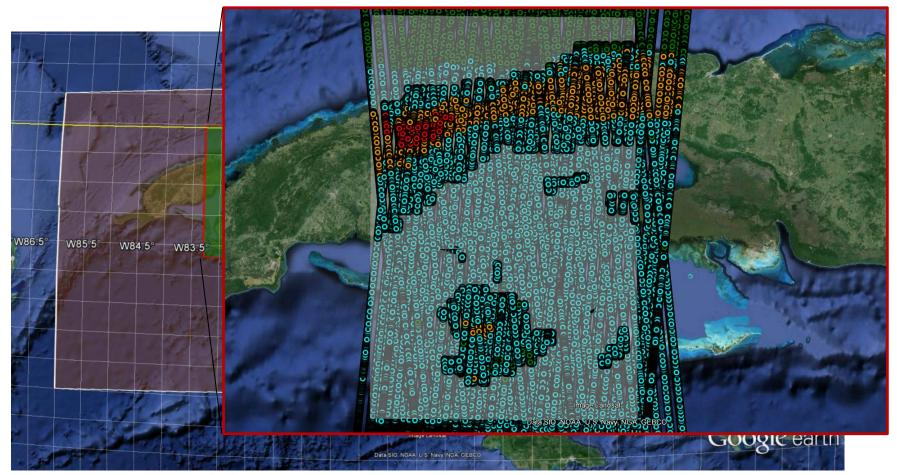
Produce a test data set to be considered in coastal zones

Subset Area of Interest:





Subset Area of Interest: 104 tracks over the subset area, 46 each cycle:



First solution consists in:

- Analysing the AoA waveform and detecting range bins far from Nadir
- Avoiding off-Nadir range bins (waveform gaps) by interpolating them
- Retracking the new rebuilt waveform

- Good results in waveforms with clear interferences far from the ocean echo
- Undesired results in more contaminated ocean waveforms (some waveforms are too much degraded after interpolation)

Second solution consists in:

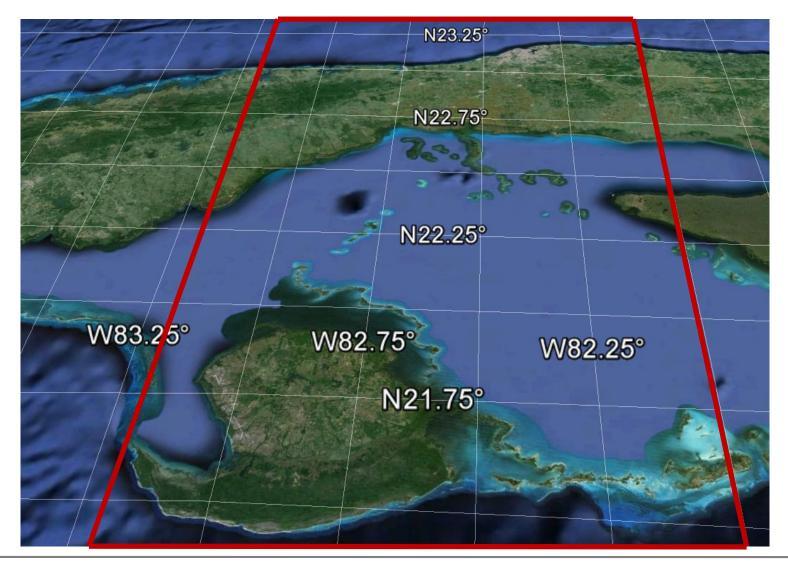
- Analysing the 3 SARin waveforms and detecting range bin closest to Nadir with coherent and high power return → seed
- Selecting a number of range bins around the seed (cut the waveform: 25 before the seed, 10 after the seed)
- Adapt the retracking routine for retracking only the selected waveform section

- Good results in waveforms with clear interferences far from the ocean echo
- Improved results in contaminated ocean waveforms wrt to first approach
- But ...

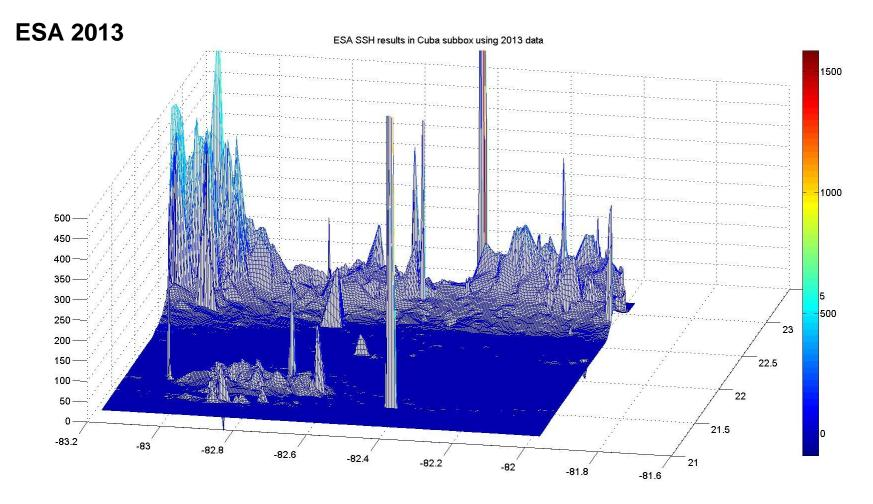
isardSAT Proposed improvement solution (II)

Results:

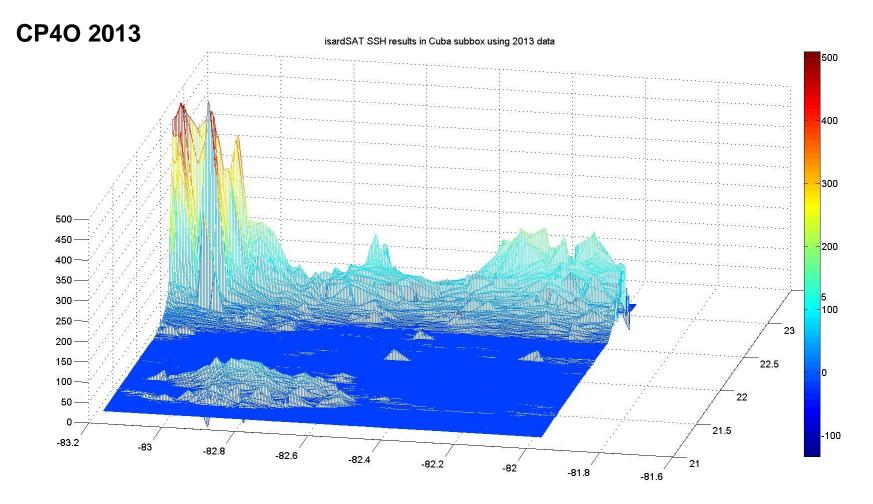
Aol



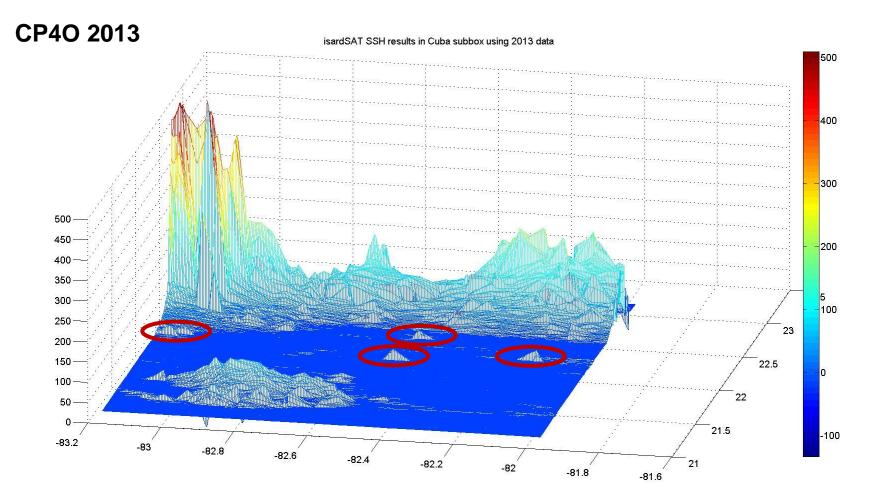
isardSAT Proposed improvement solution (II



isardSAT Proposed improvement solution (I

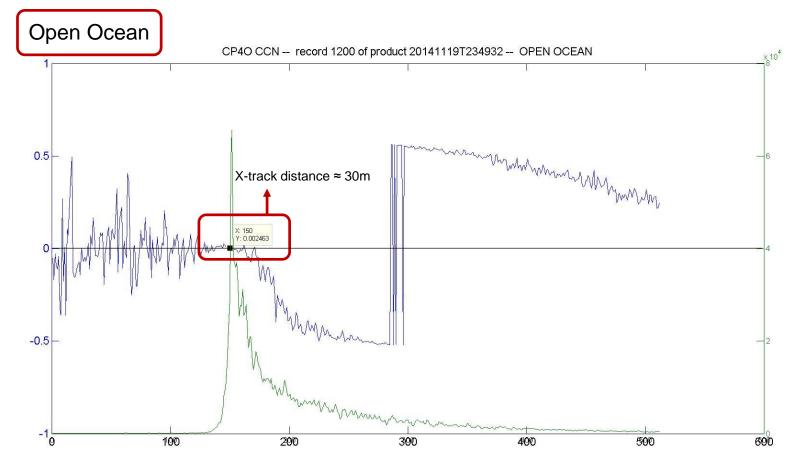


isardSAT Proposed improvement solution (I

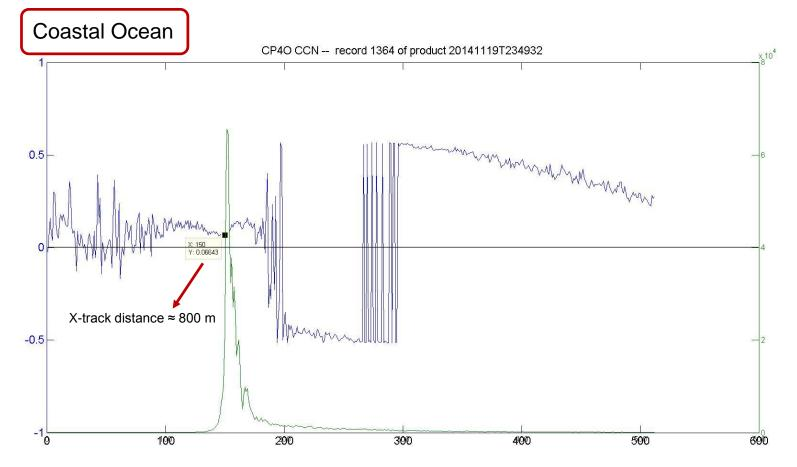


isardSAT Proposed improvement solution (II

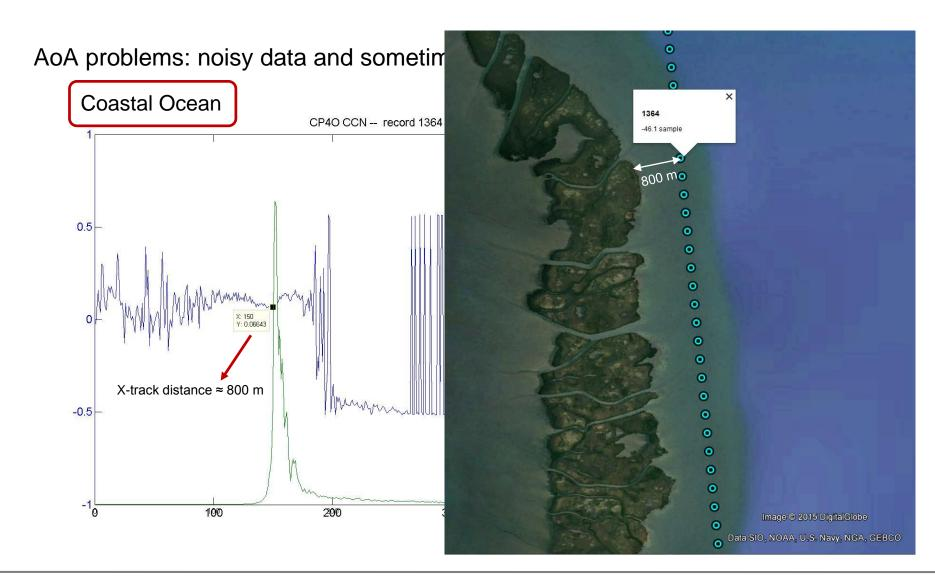
AoA problems: noisy data and sometimes not reliable in coastal zones



AoA problems: noisy data and sometimes not reliable in coastal zones



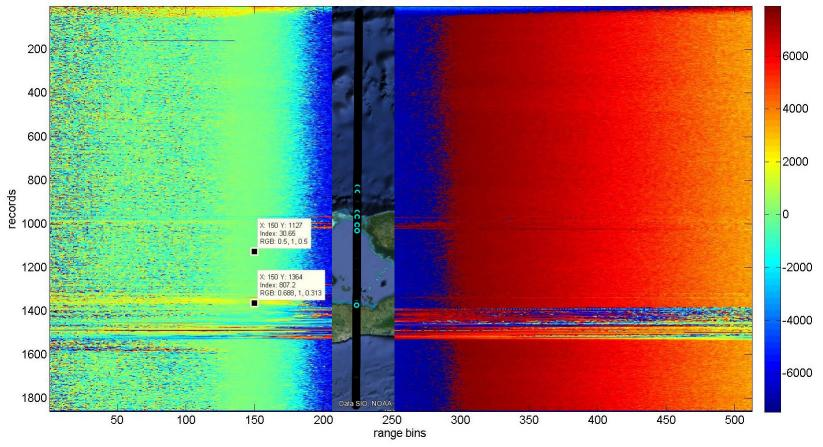
isardSAT Proposed improvement solution (II)



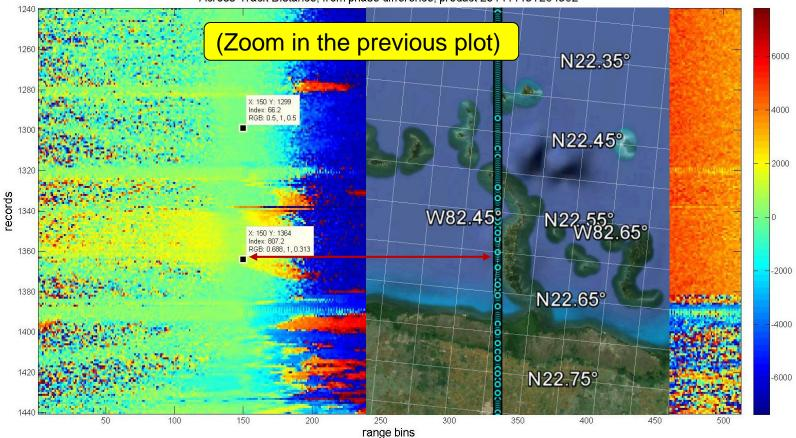
isardSAT Proposed improvement solution (II

AoA problems: noisy and sometimes not reliable data

Across-Track Distance, from phase difference, product 20141119T234932

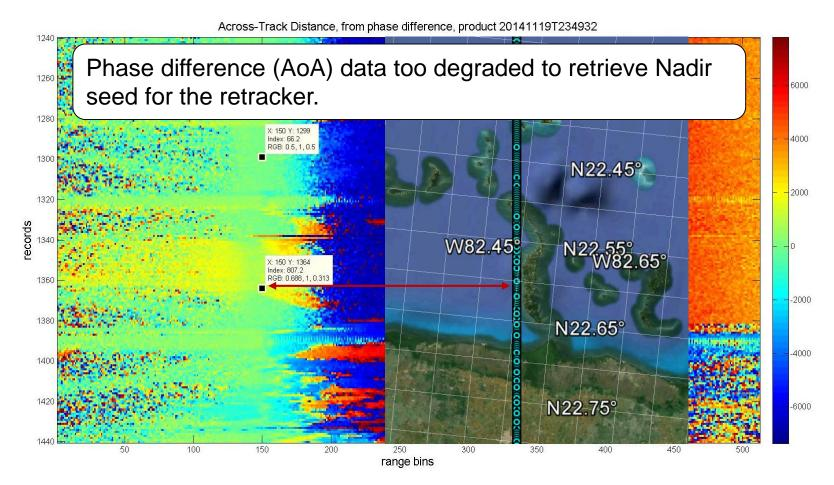


AoA problems: noisy and sometimes not reliable data



Across-Track Distance, from phase difference, product 20141119T234932

AoA problems: noisy and sometimes not reliable data



This third solution follows a **different approach**, not based in the SARin AoA data, but taking advantage of the previous algorithms.

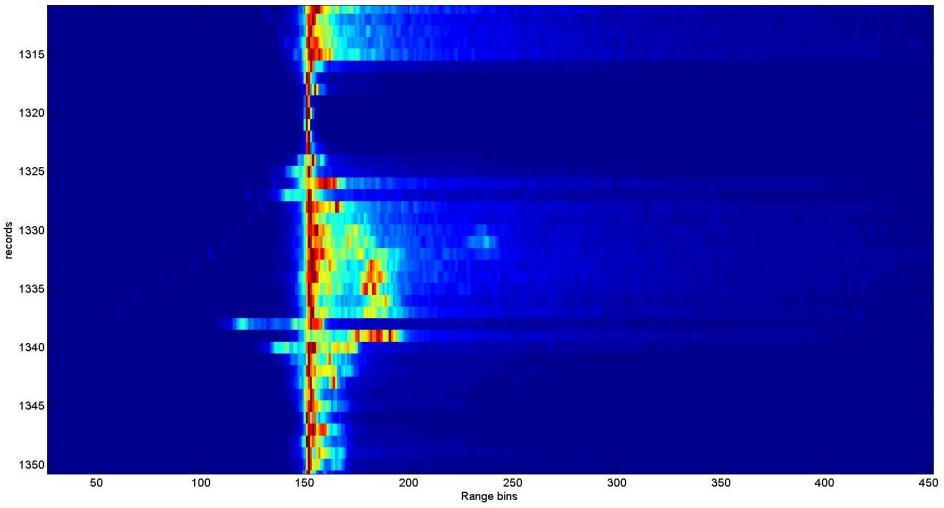
Hence, it could work for all modes (also SAR and LRM), and for all altimeters (need of adapting the processing for each mission case).

The third solution consists in:

- Analysing the **Window Delay** behavior along the track for avoiding jumps while over the ocean (open or coastal)
- Cutting the waveforms around the stable Window Delay driven potential LEP.
- Retracking the new "cut waveform"

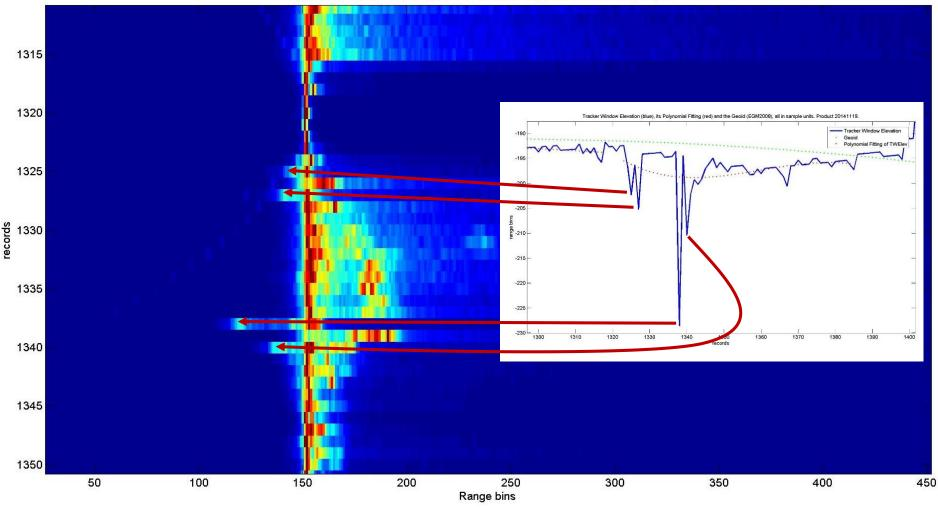
Example of Window Delay jumps in a single track:

Waveforms near cays. Product 20141119. Tagged Window Delay jumps.

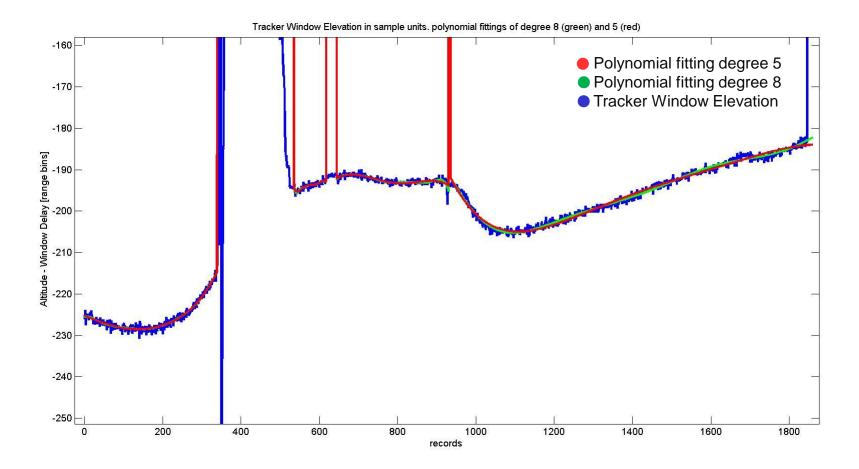


Example of Window Delay jumps in a single track:

Waveforms near cays. Product 20141119. Tagged Window Delay jumps.

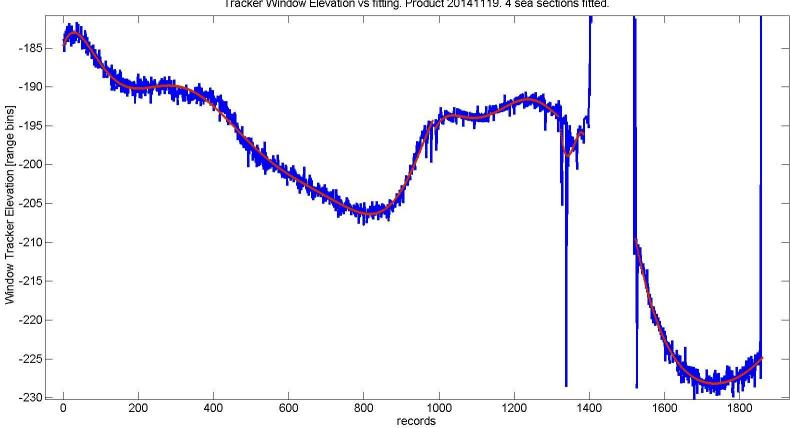


Polynomial fitting of each Window Delay sea section along track (which polyfit degree?)



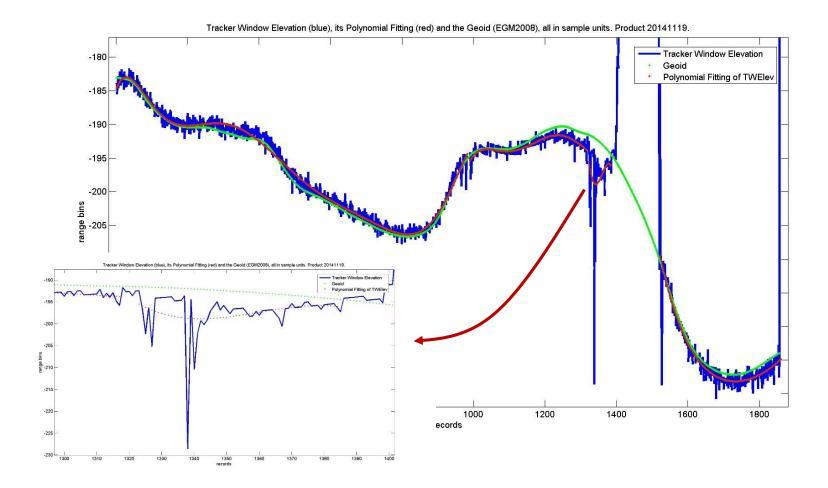
Proposed improvement solution (III) isardSAT New solution for every modes

Polynomial fitting of each Window Delay sea section along track (dynamic polyfit degree)

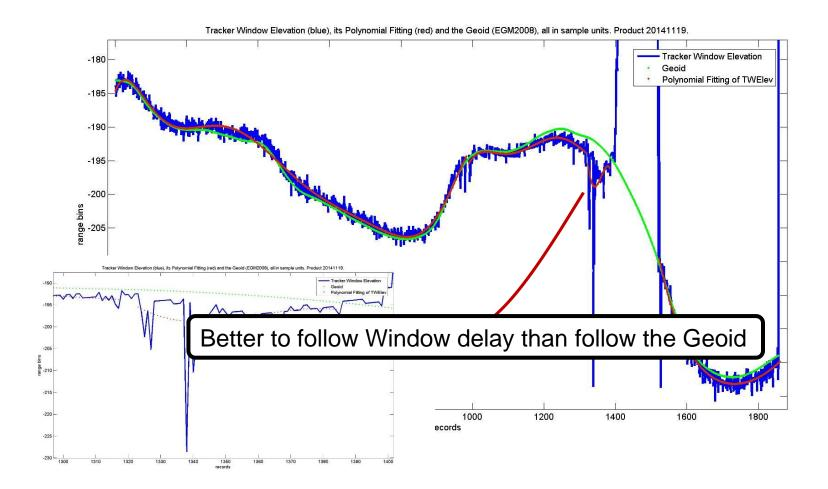


Tracker Window Elevation vs fitting. Product 20141119. 4 sea sections fitted.

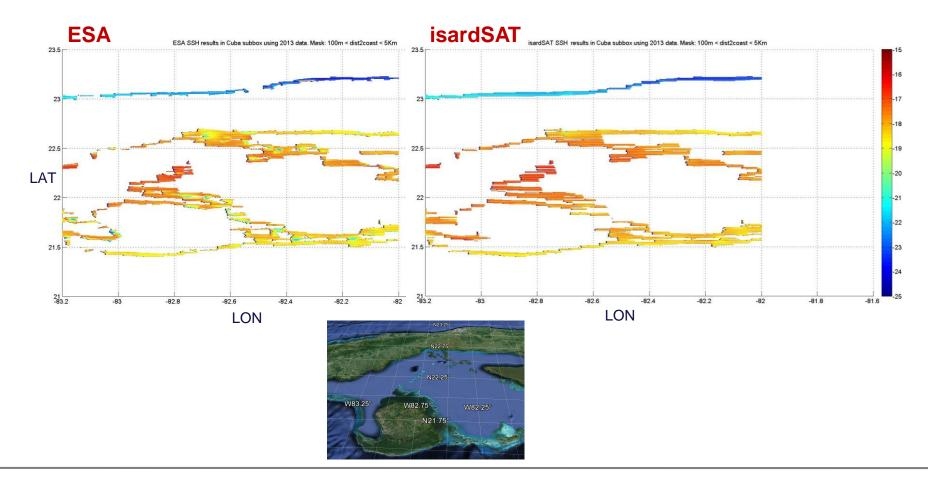
What about following the Geoid? (more stable, good for noisy short sea sections)



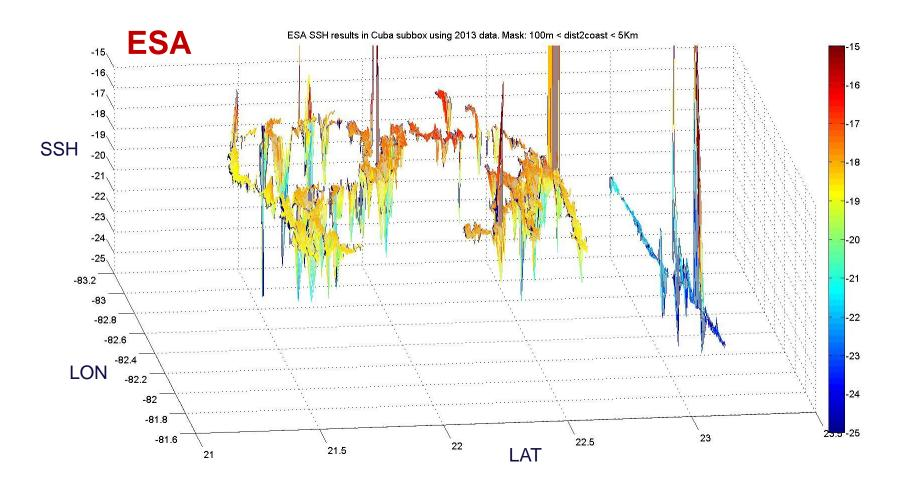
What about following the Geoid? (more stable, good for noisy short sea sections)



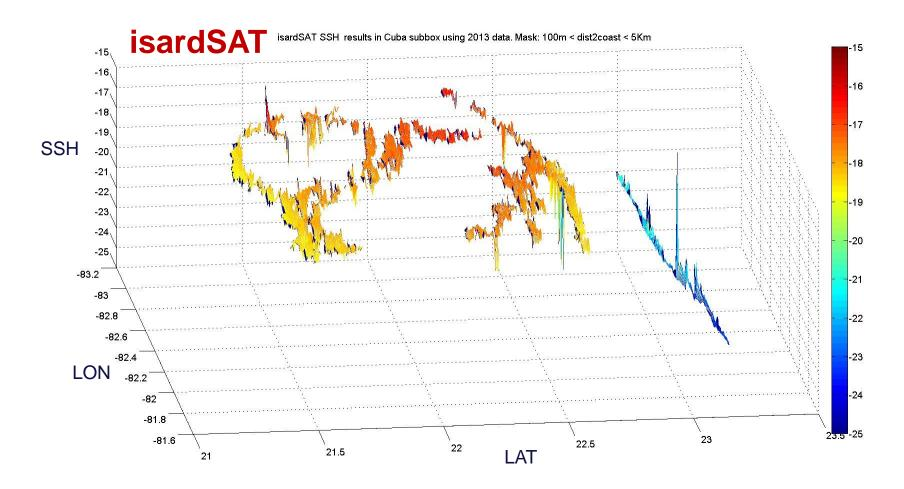
New SSH figures: Only Coastal SSH retrievals (100m to 5Km offshore)



New figures: Only Coastal SSH retrievals (100m to 5Km offshore)

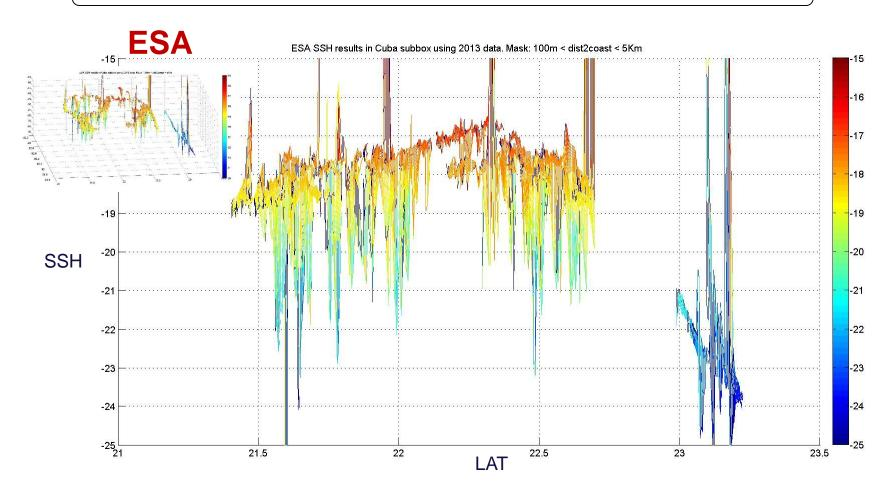


New figures: Only Coastal SSH retrievals (100m to 5Km offshore)



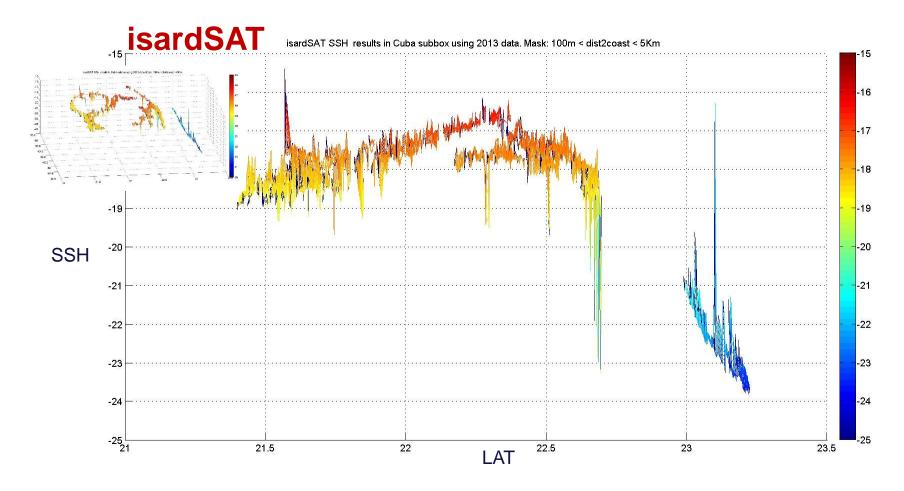
isardSATProposed improvement solution (III)New solution for every modes

New figures: Only Coastal SSH retrievals (100m to 5Km offshore)



isardSATProposed improvement solution (III)New solution for every modes

New figures: Only Coastal SSH retrievals (100m to 5Km offshore)

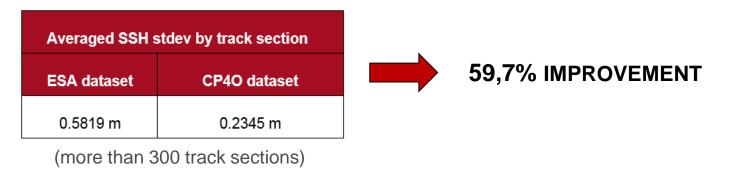


Statistics of improvement

Overall standard deviation of the dataset:

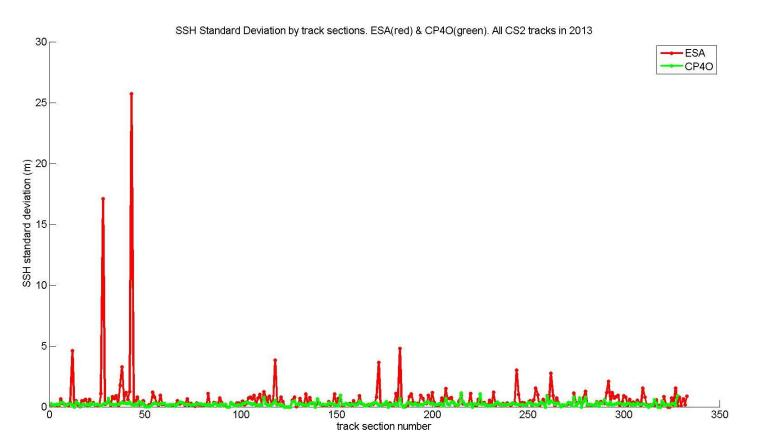
Comparison of overall SSH standard deviation	
ESA dataset	CP4O dataset
2.6985 m	1.5671 m

Individual track sections standard deviation:



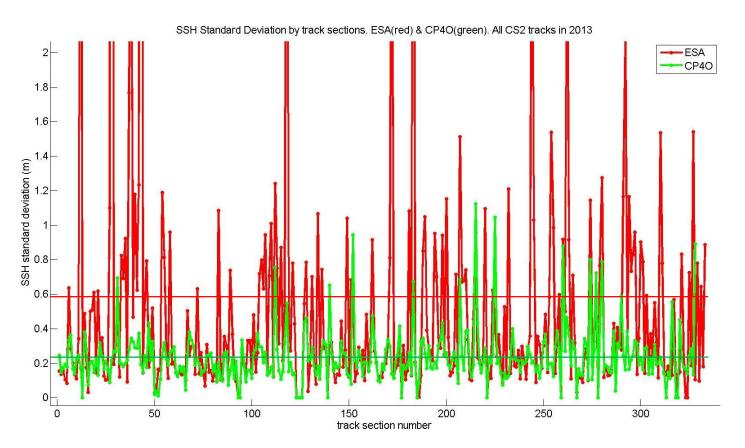
Statistics of improvement

Individual track sections standard deviation:



Statistics of improvement

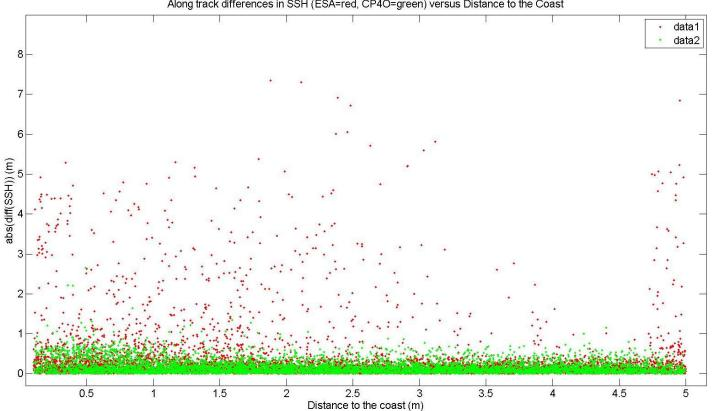
Individual track sections standard deviation:



Proposed improvement solution (III) isardSAT Assessment

Statistics of improvement

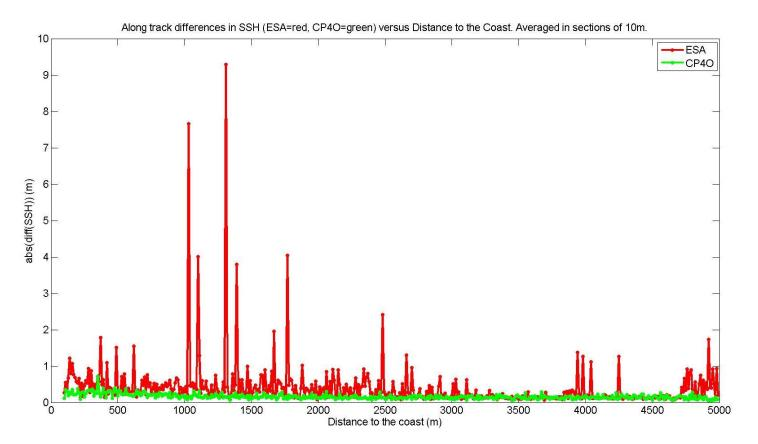
SSH diff vs distance to the coast (abs(diff(SSH))):



Along track differences in SSH (ESA=red, CP4O=green) versus Distance to the Coast

Statistics of improvement

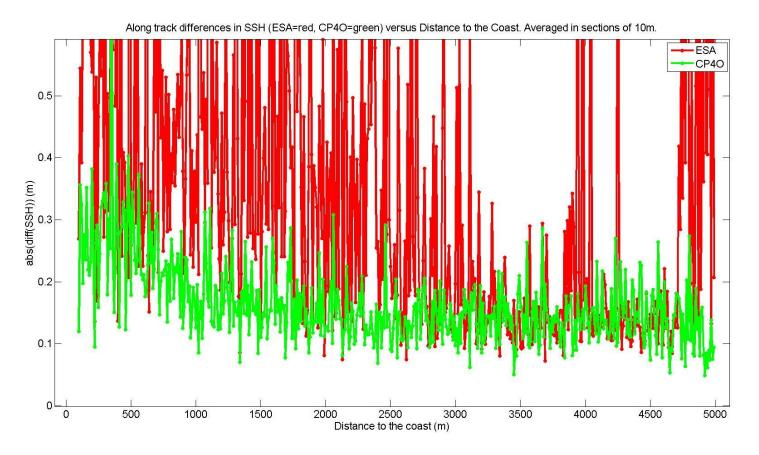
SSH diff vs distance to the coast: average 10m



isardSAT Assessment

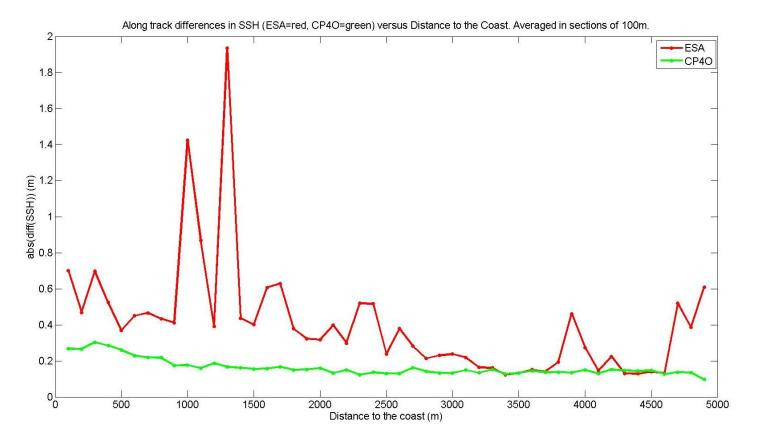
Statistics of improvement

SSH diff vs distance to the coast: average 10m



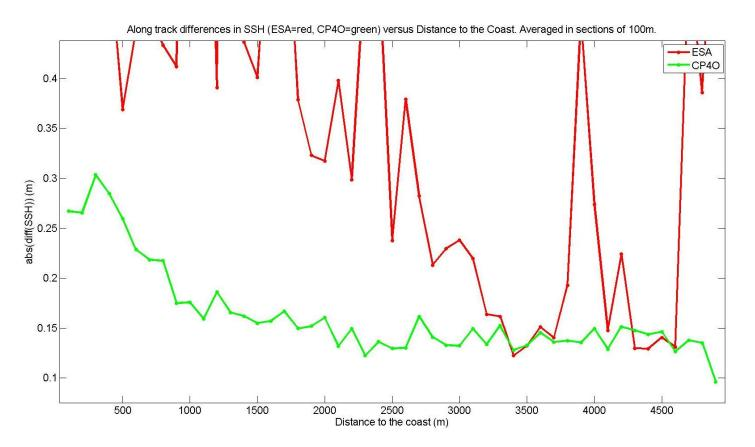
Statistics of improvement

SSH diff vs distance to the coast: average 100m



Statistics of improvement

SSH diff vs distance to the coast: average 100m



isardSAT Conclusions

CONCLUSIONS:

- In some scenarios it is very difficult to retrieve Nadir information (AoA≈0).
 Hence, no possible seed production for the retracker from the AoA.
- The methodology applied for SARin coastal has been exploited for a general approach using the Window Delay, valid for all modes → CryoSat SAR/LRM, S-3, EnviSat, etc.
- Improved (60%) coastal SSH retrievals throughout the Aol.
- Yet some SSH spikes to be solved.
- Some coastal waveforms are impossible to be solved due to its level of contamination.
- Open Street Map has showed to be of great value for land/sea masking in complex coastal topography areas.

isardSAT Looking Forward

Looking Forward:

- The method here developed starts from L1b products.
 SAR/SARin L1b stack dedicated processing could be of great benefit for Coastal Ocean SSH estimations.
- A combination of the AoA & Window Delay solutions could be adopted, taking the best from both (synergic approach).
- The code here developed could be adapted to the soon starting Sentinel-3 mission coastal processing.
- Also it could be adapted to previous missions (EnviSat, Jason-2, etc).



Thank You